

closed in 1966.

tunnel was built in 1945 and was used until the line was engineering achievement in its day. The bypass around the The tunnel is 340m long and was considered a major

330,000 bricks.

dynamite to work with. The roof was sealed with more than work for the 300 workers who had only picks, shovels and 1894, and took more than a year to build. It was dangerous WA. Designed by CY O'Connor, the tunnel was constructed in Visitors can walk through the only historic railway tunnel in

Swan View Tunnel

Please note: the falls are seasonal and dependent on rainfall.

the main picnic area

- Swan View Tunnel is an easy 5km return walk or cycle from main picnic area
- Hovea Falls is an easy 2km return walk or cycle from the the main picnic area
- National Park Falls is an easy 2km return walk or cycle from can be seen from the trail include:

can be enjoyed by walkers and cyclists. Major features that in the late 1880s. 6km of the trail passes through the park and the old Eastern Railway that formerly linked Fremantle to York The Railway Reserves Heritage Trail, a 41km loop trail, retraces

Railway Reserves Heritage Trail



Above Picnic area. Below Vista from Park Road entry.

Caring for John Forrest



Protect our environment

- Please do not feed any native animals or birds.
- Dogs are not permitted in the park.
- Picking wildflowers is prohibited.
- Leave the natural area as you find it.

- Take your rubbish with you or put it in the bins provided.
- Remember, cigarette butts are litter too.

Be cool

Fires and camping are not permitted anywhere in the park.

- Tread lightly on slippery gravel and wet surfaces.
- The park contains waterfalls and rock areas. Extreme caution must be taken to avoid slipping and falling in such areas.
- Remember, your safety in natural areas is our concern but your responsibility.



the skies. picnic area, while wedge-tailed eagles can be seen soaring in splendid fairy-wrens and mapgies are common visitors to the home to over 90 species of birds. Twenty-eight parrots, Birdwatching is a favourite activity in the park which is

echnida or quenda. afternoon. You may also be lucky enough to see an the picnic areas during the early morning and late western grey kangaroos are commonly seen around While most of the mammal life is secretive and nocturnal,

Above right Mahogony Creek. Above Spider orchid. Top right Splendid fairy-wren. Photo – Carol Strang.







view the profusion of wildflowers throughout the park. the end of winter and during spring are the best times to The park is home to a variety of plants and animals. Towards

Flora and fauna

Highway opposite the Glen Forrest Shopping Centre. entrance that is 2.3km further east along the Great Eastern However the park can be accessed at all times from the the park, opposite Bilgoman Pool, is locked daily at 4pm. The park is open at all times. The western entrance to

Opening hours

Heritage Trail for walkers and cyclists. in 1966 and has been converted into the Railway Reserves train for the people of Perth. The rail line was discontinued in the early 1930s making the park a popular day trip by and 1901. The first recreation facilities were constructed Forrest, who was Premier of Western Australia between 1890 in honour of the famous explorer and statesman, Sir John National Park, it became John Forrest National Park in 1947 Park is WA's oldest national park. Formerly Greenmount proclaimed a national park in 1900, John Forrest National Originally declared as a conservation reserve in 1898, and

national park Western Australia's first

Above Vista from Park Road entry.



Above left Wedge-tailed eagle. Photo – Rick Dawson. Above right Track along Mahogony Creek.

Want to return to John Forrest or go to another national park?

Do you visit national parks often? An extended Park Pass may be the answer. Day entry passes can be used towards the purchase of an annual or holiday park pass for Western Australia. An annual local park pass provides 12 months' unlimited entry for Perth residents to John Forrest National Park, Walyunga National Park and Avon Valley National Park. Please see a ranger or visit exploreparks.dbca.wa.gov.au for more information.

More information

John Forrest National Park

Park Road, Hovea Ph: (08) 9298 8344

Department of Biodiversity, Conservation and **Attractions**

Parks and Wildlife Service Perth Hills District 275 Allen Road Mundaring WA 6073 Ph: (08) 9290 6100

dbca.wa.gov.au

Police: 13 14 44

In the event of an emergency, call 000. The nearest emergency hospital is located in Midland.

Information current as at April 2018. This document is available in alternative formats on request.




Department of Biodiversity, Conservation and Attractions



Front cover Swan View Tunnel.

John Forrest National Park



Visitor guide



Department of Biodiversity, Conservation and Attractions



RECYCLE Please return unwanted brochures to distribution points

Walk trails

All walks start at the main picnic area. Choose a walk that suits your ability and fitness level.

Walking safely

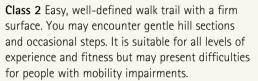
- Take 3-4 litres of water per person.
- Wear sturdy footwear, a hat and sunscreen.
- Tell someone responsible where you are going and let them know when you return.
- Bushwalking is not recommended in hot or other extreme weather conditions due to the risk of bushfires or winter storms.

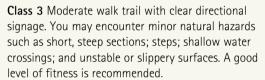
Walk trail classifications

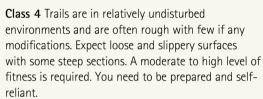
Parks and Wildlife Service walk trails are assigned a 'Class' to indicate degree of difficulty. Check trailhead signs at the start of walks for classification information.

The walk trail classes range from Class 1 (universal access), which is suitable for wheelchairs, to Class 5, which requires walkers to be fit, experienced and suitably equipped. The walk trails in this brochure range from Class 1 to Class 4.

Class 1 Well-defined walk trail with a firm, even surface with no steep sections or steps. It is suitable for all levels of experience and fitness.











Trail summary

Jane Brook Promenade 10

Class 1 (Easy ~ 300m loop) - allow 30 minutes

Stroll along the quaint rock-lined paths around the Jane Brook Weir to find a quiet seating nook constructed during the 1930s Depression by sustenance workers. This trail is paved and is suitable for prams and wheelchairs with assistance.



National Park Falls Walk 2

Class 2 (Easy ~ 2.5km loop in anti-clockwise direction) - allow 1 hour

A lovely trail that runs along Jane Brook to National Park Falls and follows the Railway Reserves Heritage Trail back to the picnic area.



Glen Brook Trail 3

Class 3 (Moderate difficulty ~ 2.2km loop in anti-clockwise direction) - allow 1 hour

Follow the path up the valley to the Glen Brook Dam discovering wildflowers, birds and possibly a kangaroo heading in for a refreshing drink. Expect some steps and slippery surfaces.



Wildflower Walk 4

Class 3 (Moderate difficulty ~ 4.5km loop in clockwise direction) - allow 2 hours

A popular walk in spring that highlights the diversity and colour of the many wildflowers in the park. Expect some short steep sections and slippery surfaces.



Class 4 (Moderate difficulty ~ 10.5km loop in clockwise direction) - allow 4 hours

Explore a section of the Eagle View Walk Trail before cutting through the middle of the park with a shorter walk option.



Eagle View Walk Trail 6

Class 4 (Moderate difficulty ~ 16km loop in clockwise direction) - allow 5 hours

Discover the serene, less explored areas of the park. A lookout with spectacular views over the coastal plain and city may reveal soaring wedge-tailed eagles. In spring, walkers can experience a profusion of wildflowers.



John Forrest Bridle Trail **1**

(15km loop) - allow 3 hours The Bridle Trail can be accessed from the

Railway Reserves Heritage Trail on the eastern side of the park. There is parking for horse floats on Victoria Road. The trail traverses the southern section of the park and joins the Railway Reserves Heritage Trail to create a loop. Horses are only to be ridden on the marked bridle trail and the Railway Reserves Heritage Trail and are not permitted within the main recreation area.

Above Glen Brook picnic area, Above right National Park Falls.

